An Application for an Official Texas Historical Subject Marker¹

Goose Creek School Community No. 9

Baytown, Harris County, Texas by Charles "Chuck" Chandler²

I. CONTEXT

All Texas Constitutions, from the 1827 Constitution de Coahuila y Tejas to the 1869 Texas Constitution, advocated the importance of education. However, from 1827 to 1876, most Texans considered education as purely a responsibility of parents and had little interest in expending tax money on the education of other people's children. The 1850 census shows no children in the Goose Creek/Cedar Bayou area to have attended school within the year. In the Compromise of 1850,³ Texas gave up about half its territory in exchange for 10 million dollars from the Federal government. This allowed the state to pay down its considerable debts and set aside \$2 million as a Special School Fund.⁴ This money was heavily invested in railroad stock and the interest from this money was to be distributed to the counties on a per capita basis to fund public education but the last railroad loans were made in 1862 and initially the railroads were not able to pay the annual interest on the loans. More money was siphoned off to build state prisons. The fund did have some positive effect because the 1860 census shows that almost all white children in the Goose Creek/Cedar Bayou area had attended school within the year. The Civil War was particularly devastating to the Special School Fund. In addition to the destabilization of financial institutions, the governor transferred almost \$1.3 million to the military board for war expenses. No funds were drawn for education from 1861 to 1870 and by the end of the war the balance which had been over \$2.5 million in 1861 was worth practically nothing. The Reconstruction Constitution of 1869 called for a uniform system of public free schools for "the gratuitous instruction of all inhabitants between the ages of six and eighteen." Attendance was made compulsory for four months per year and schools were integrated. The system was to be supported by replenishment of the Special School Fund, which could never again be used for any other purpose. However, in the wake of Reconstruction all of these reforms were extremely unpopular with the white southerners of Texas.⁶ They were not enforced and all were replaced in the 1876 Constitution. Only a few school houses had been built in the entire state up to this point and classes were mostly held in churches, barns or whatever building could be found.⁷ By 1872, only \$478,820 was left of the original \$2 million.⁸

The 1876 Texas Constitution⁹ and the laws which were passed in its wake completely revamped the

education system in Texas and started the state on the path to our present system. ¹⁰ This is the constitution still in effect today, although it has been amended many, many times.

II. OVERVIEW

After the death of her husband, Anson Jones,¹¹ in 1858, Mary Smith McCrory Jones¹² moved her family to Galveston and then in 1859, to Goose Creek. That same year she purchased her farm called Headquarters from the estate of Henry G. Smith, with Ashbel Smith having Power of Attorney for his brother's affairs.¹³ Her children attended the Harmony Grove school, held in the Methodist chapel of the same name¹⁴ which was located on Dr. John L. Bryan's property¹⁵ ¹⁶ just north of today's Missouri Street on the west bank of Goose Creek.¹⁷ In 1859 the school was taught by Mr. and Mrs. Kemp¹⁸ and from 1863 to 1866 was taught by Rev. C. C. Preston.^{19, 20}

As early as 1841 school district boundaries were defined by Justice Precinct boundaries. Goose Creek, Lynchburg, and Cedar Bayou were located in Precinct 3 which became School District No. 8.²¹ After the Civil War, Thomas Benjamin Gaillard²² moved his wife and nine children from their home in Adams County, Mississippi to the east bank of Goose Creek. Soon after their arrival in 1867 his daughter, Linna, opened a school for the local children²³ in a two-room cabin located on her family's land, which had been used by Confederate troops garrisoned there during the Civil War.²⁴ In the 1870 census she was one of three teachers enumerated in Subdivision 35 of Harris County, which consisted of all County land east of the San Jacinto River. Almost all of the white school-age children in the Goose Creek area had attended school within that year.²⁵

In 1873, School District No 8 was re-established, ^{26,27} but in 1876, the constitution and the school law passed that year abolished the existing Common School Districts and established what were called "School Communities". ²⁸ The requirements for a School Community consisted of having a building in which to conduct classes, a list of any number of students between the ages of 8-14, and a board of trustees consisting of three members. School was held four months a year and the school day was of 7 hours duration. Attendance by the students was not compulsory, although attendance was kept in a day book by the teacher as a requirement for her pay, which was based on the number of students in class.

Thirty-five School Communities were established in all of Harris County. The three School Communities in the Baytown area were Cedar Bayou No. 5, Goose Creek No. 9, and Lynchburg No. 24.

Mary Jones' son, Cromwell Anson Jones, was the elected County Judge of Harris County and all the county's schools came under his jurisdiction. Ashbel Smith²⁹ was appointed as head of the Harris County School Board of School Examiners.³⁰

Land for Goose Creek School Community No. 9 was donated by Mary Jones at the request of Thomas Gaillard. In his letter of October 28, 1875, he says,

"Dear Madame, The Public School Committee asked me some time ago to write you and ascertain if you will sell or <u>donate</u> to the State a piece of land out of your corner, next to Mrs. Franck's place on the road to Cedar Bayou. Whereon to build a public school house the Committee say it might be of advantage in the Sale or rent of the net of your place. I have been sick not able to write for more than a month and now have only strength to say "God bless you". Sincerely Your friend, Thos. B. Gaillard".³¹

She forwarded the letter to her son, County Judge C. Anson Jones, adding "I thought you had made the Deed asked for within. You had better make it at once. MJ." because she was preparing to sell the land. For some reason, the deed was not drawn up until 1879 and not filed with the county until 1880.³³ The date of this deed coincides with the date of the deed to David Wiggins and also indicates that the school continued in operation throughout this time.

The 1-1/2 acres of land was located inside the bend of today's junction of West Main and South Main Streets in Baytown.³⁴ Goose Creek School Community No. 9 was established on November 22, 1876 by Harris County and \$39.90 was granted for the school in which classes had commenced two months earlier.³⁵ The state constitution allocated \$2.825³⁶ per student, meaning there were 14 students enrolled in the first class. The petitioners for the application were Gilbert Brooks, T.S. Tabb "and others." Lafayette Jones, Henry F. Gillette,³⁷ and Jesse Brooks were appointed as trustees. The list of students submitted with the charter application has not survived. However, the 1880 census shows 15 children living near the school, with 8 of them being children of board members or petitioners.

The School Committee was formed before October, 1875³⁸ and the school house was built before November, 1876.³⁹ The 1875 Constitution passed with voter approval in February, 1876⁴⁰ so plans for the school were already being made before the Constitution took effect. As was common practice at the time, the building would have been built by parents and friends of the community.⁴¹ It was constructed of wood planks and was probably not painted. No pictures are known to exist but the 1943 aerial image

shows it to be about 12 ft x 20 ft.⁴² It had a door and windows for light and ventilation. The furniture consisted of two rows of homemade benches and a teacher's desk of crude style. A dry goods box was used for a library. The books, mostly religious, were furnished by Cedar Bayou Methodist Church.⁴³ The first teacher in this school was Linna Gaillard.⁴⁴ Public school teachers were required by law to be certified by the state and her teacher certificate renewal was received by the County in August 1877 so it is likely that she was the teacher for the following year as well. ⁴⁵ The teacher from 1879 to 1881 was probably Mary Johnson, who was enumerated in June as a Teacher in the 1880 census, living in the home of Ashbel Smith. ⁴⁶

The school building also served as a chapel. Dorris Isenhour writes in her memoirs about "attending church services in a tiny schoolhouse across Goose Creek (mainly to meet our beaux) where we sweated out a long and fearful service by an old itinerant preacher."

Among many other changes, the 1884 school law allowed creation of a system of School Districts run by the county. Goose Creek and Cedar Bayou were the only schools in School District 15, which extended between Goose Creek stream and Cedar Bayou north to today's FM-1942 Road. At some point, the old Goose Creek school building was moved to the border of the north edge of David Wiggins' land, 48 just east of today's George Washington Carver Elementary. A 1928 fire at Harris County Department of Education destroyed school records prior to 1888 but surviving records show that from 1888 until 1895 the teachers were Katie Gaillard, Stella McCracken, Annie Langford, Mamie Blackshear, and Clement Appleyard.⁴⁹ In 1896 the teacher was Laura Alden.⁵⁰ In 1889 Wiggins had sold 59 acres to Jesse Knowlton⁵¹ who subdivided the land and in 1892 sold the tract on which the school stood to Ephraim Taylor.⁵² Separate colored and white school trustees had been required by the Texas constitution since the School Act of 1884⁵³ was enacted and in 1897 Ephraim Taylor, Charles Barrett, and George Gillette were elected as School District 15 Trustees.⁵⁴ They were immediate neighbors, all living on tracts of land purchased from Jesse Knowlton and were the only blacks to ever serve as School Trustees in District 15. That year the school became the first colored school in Goose Creek and for the next fourteen years white children had to either be schooled at home⁵⁵ or travel several miles to attend classes at Cedar Bayou. Taylor, Barrett, and Gillette were re-elected in 1898⁵⁶ and the 1900 census shows five black school age children living in the immediate neighborhood who had attended school within the year. Four of the children were enumerated in the census as being at school.⁵⁷ The County

Commissioners records called for colored trustees for each subsequent year through at least 1906 but no colored trustees were elected in District 15 after 1899. The school closed sometime between 1900 and 1904 when Ephraim Taylor sold his land⁵⁸ and for the next few years there was no public school in Goose Creek at all.⁵⁹ In 1905⁶⁰ and 1906⁶¹ most districts in the county, including School District 15, didn't even hold an election for School Trustees, black or white. In the 1910 census, no black children in the neighborhood had attended school within the year and none could read or write.⁶² It would be 1921 before a black school was re-established in Goose Creek.⁶³

With the discovery of oil in 1908 and the subsequent population explosion, a school was opened at Goose Creek in 1911 to serve the children of white oil field workers. The teacher, Alice Mae Bullard, conducted classes in a tent provided by her father. A more permanent school opened the following year under Erma McMasters⁶⁴ and was later taught by Cora Lazenby. By 1916, the student population had outgrown that building⁶⁵ and a portable annex was added.⁶⁶ The "New Town" of Goose Creek had been developed in 1916 north of the oil field and the "Old School House" was reopened as a school for white children in that community.⁶⁷ Gushers, fires, explosions and gas releases in the oil field caused several school closures in the fall of 1916 and forced the oil field school to close in 1917.⁶⁸

The student population of Goose Creek continued to grow to over 400 in 1918⁶⁹ and in August, 1919 the old school house was upgraded with plumbing and toilets⁷⁰ Roof repairs were made and lighting was installed in October, 1920.⁷¹ By 1921 Goose Creek ISD had at least six grammar schools teaching grades 1-3 spread throughout the Tri-Cities.⁷² Grades 4-6 attended classes at "The Barn" ⁷³ ⁷⁴ and grades 7-11 attended classes at the YMCA.⁷⁵ The school population in 1922 was up to 1200 and twenty-eight teachers were employed by the school district.⁷⁶

With the passage of the \$200,000 school bond in 1922 and opening of new school buildings in 1923,^{77 78} the Old School House had finally outlived its usefulness and was closed for good. After its service as a school was over, the building still existed as a storage shed or barn until at least 1966.⁷⁹ It was located in a pasture on High Street near Anson Jones Elementary and children walking home from school considered it a "haunted house". It became a "double-dog-dare" to go inside.⁸⁰ According to historical aerial photographic images, the building was gone by 1973.

In February, 1908, R. D. Smith and John Ilfrey, Trustees of School District No 15 had petitioned the Harris County Commissioners Court for sale of the 1-1/2 acres of land which Mary Jones had donated.⁸¹ The petition was filed but no action on the land was taken until 1926, when Harris County transferred the land to the Goose Creek Independent School District (GCISD).⁸² In 1928, the state gave permission for the school district to sell the land to raise funds for purchase of new school land, so the 1-1/2 acres was sold to the Tyrell-Garth Investment Company.⁸³ Part of it became the road bed for the West Main – South Main junction. In 1931 the property was subdivided and sold in parcels.⁸⁴ Today there is a house, a church, an empty building, and a business on the land but the only part of the original 1-1/2 acres is still in public use is the road bed and traffic island in the Pelly area of Baytown.⁸⁵

The Goose Creek area today is served by the Goose Creek Consolidated Independent School District (GCCISD) headquartered in Baytown, Texas.⁸⁶ The district serves all of Baytown and Highlands, Coady, McNair, and outlying areas of East Harris County, as well as a portion of West Chambers County. Currently, the district has 14 elementary schools (K-5), 5 junior high schools (6-8), 4 high schools (9-12), a career center, and two alternative centers for education.⁸⁷

III. SIGNIFICANCE

Goose Creek School Community No. 9 was the first school in present day Baytown built on land designated as school property. In 1876 Mary Smith McCrory Jones, the widow of the last President of Texas and future first President of the Daughters of the Republic of Texas, donated one and a half acres of her farm to Harris County on which to build a public school. The request for the donation came from Thomas Gaillard, her neighbor and owner of the land which would eventually become the Goose Creek Oil Field. Her youngest son, Harris County Judge Cromwell Anson Jones (1850-1888), also had jurisdiction over all the schools in Harris County. He grew up in today's Pelly area and in the 1860s had attended school at the Harmony Grove church building, located near Goose Creek stream. Ashbel Smith, physician, diplomat, official of the Republic of Texas, first President of the Board of Regents of the University of Texas, and owner of nearby Evergreen Plantation, served as Chairman of the County Board of School Examiners.

The school house was built and paid for by parents and friends of the 14 students between the ages of 8-14 who were enrolled in the first class. It was a tiny wooden plank building, about 12' x 20' in size. The

furniture consisted of two rows of homemade benches and a teacher's desk of crude style. A dry goods box was used for a library. The books, mostly religious, were furnished by Cedar Bayou Methodist Church. The first teacher in this school was Thomas Gaillard's daughter, Linna. Classes were conducted in the building at this location until 1884, when it was moved about a half mile north to land just behind the existing George Washington Carver School. At some point, classes stopped but resumed in 1888 with Linna's sister, Katie Gaillard, as the teacher. The school continued for several years under the instruction of Stella McCracken, Annie Langford, Mamie Blackshear, Clement Appleyard, and Laura Alden. From 1897 until after 1900 the school served as the first public school for Black children in Goose Creek.

The influx of oil field and refinery workers and their families due to the discovery of oil drove the student population from about 30 in 1916 to 400 in 1918 to more than 1200 in 1922. The old school house underwent repairs and upgrades during this time and other buildings were rented and built in which to conduct classes. In 1922 a \$200,000 school bond election passed and with the opening of several new schools in 1923, the old school house had finally outlived its usefulness and its school bell rang for the last time.

IV. DOCUMENTATION

The Development of Education in Texas © 1925, by Frederick Eby, Ph.D., LL.D., Professor of the History of Education, The University of Texas (The McMillan Company). https://archive.org/details/developmentofedu00ebyf

The Story of Texas Schools © 1955, by C.E. Evans, President Emeritus, Southwest Texas State Teachers College (The Steck Company, Austin).

The Texas Almanac for 1873, and Emigrant's Guide to Texas, book, 1873; (texashistory.unt.edu/ark:/67531/metapth123778/: accessed August 25, 2018), University of North Texas Libraries, The Portal to Texas History, texashistory.unt.edu; crediting Texas State Historical Association.

The New Encyclopedia of Texas. © 1924; 2 vols. Revised Edition edited by Ellis Arthur Davis (Texas Historical Society.)

The History of Baytown by Margaret Swett Henson. (Bay Area Heritage Society, Baytown, Texas; 1985.)

Harris County, Texas. East of the San Jacinto River, A tapestry of local Historical Information: Highlands – Lynchburg Area – Baytown – Goose Creek – Pelly – Crosby – Huffman and more by Vern E. Miller; (Highlands, Texas; Privately published 2001).

A Social History of Baytown, Texas 1912-1956 by Olga Miller Haenel. (Austin, Texas. The University of Texas, January 1958. Thesis for Degree of Master of Arts).

Suffer the Children: A History of the Confederate Orphanage at Bayland, Harris County, Texas 1867 to May 1918 by Trevia Wooster Beverly. (Houston, Texas: Tejas Publications & Research, 1985.)

Goose Creek Gasser, One of the Baytown area's first newspapers, a forerunner of the present-day Baytown Sun, Edward Herman Bell and other investors, including Hugh Echols, Jr. (1898-1964), Clarence Fortinberry (1891-1975), and Bell's brother-in-law, William McCree Bonds (1882-1949), bought the Goose Creek Gasser from Boyer in December 1924. The new owners changed the name of the publication to the Semi-Weekly Tribune, published by the Tribune Printing Company Inc. on Tuesdays and Fridays, with the slogan, "A Landlocked Harbor Where the Ship Channel Meets the Sea." http://www.baytownhistory.org/images/BaytownSunMarkerApp.pdf

Harris County Archives, 11525 Todd Street, Suite 300, Houston, TX 77055. Diane Trautman, Harris County Commissioner Clerk, Sarah Canby Jackson, CA, http://www.cclerk.hctx.net/

Minutes of the School Board Meetings, 1919-1923, Goose Creek Consolidated Independent School District, 4544 Interstate 10 East, Baytown, Texas 77521. 281.420.4800. Mailing Address: P.O. Box 30, Baytown, Texas 77522. GCCISD webpage: http://www.gccisd.net/

¹ Sponsored by the Baytown Historical Preservation Association. 5117 North Main Street, P.O. Box 1244, Baytown, Texas 77522-1244. (281)421-2099 info@baytownhistory.org http://www.baytownhistory.org/

² Vice President, Baytown Historical Preservation Association, assisted by Trevia Wooster Beverly, Harris County Historical Commission (1995-) and Chairman of the Advisory Council for the Baytown Historical Preservation Association.

³ Texas received \$10 million in exchange for ceding to the national government all land north and west of a boundary beginning at the 100th meridian where it intersects the parallel of 36°30', then running west along that parallel to the 103d meridian, south to the 32d parallel, and from that point west to the Rio Grande. The bill had the support of the Texas delegation and of moderate leaders in both the North and South. Though there was some opposition in Texas to accepting the proffered settlement, voters at a special election approved it by a margin of three to one. *Handbook of Texas Online*, Roger A. Griffin, "COMPROMISE OF 1850," accessed September 16, 2018, http://www.tshaonline.org/handbook/online/articles/nbc02.

⁴ The Special School Fund was the predecessor of the Permanent School Fund which was funded in the 1876 Constitution. https://tshaonline.org/handbook/online/articles/khp01

⁵ The Development of Education in Texas © 1925, by Frederick Eby, Ph.D., LL.D., Professor of the History of Education, The University of Texas (The McMillan Company). Page 151.

⁶ The Development of Education in Texas © 1925, by Frederick Eby, Ph.D., LL.D., Professor of the History of Education, The University of Texas (The McMillan Company). Page 162.

⁷ *Handbook of Texas Online*, Max Berger and Lee Wilborn, "EDUCATION," accessed September 16, 2018. https://tshaonline.org/handbook/online/articles/khe01

- ¹⁰ "The Constitution of 1876 is the sixth constitution by which Texas has been governed since independence from Mexico was achieved in 1836. It was framed by the Constitutional Convention of 1875 and adopted on February 15, 1876, by a vote of 136,606 to 56,652, and it remains the basic organic law of Texas." *Handbook of Texas Online*, Joe E. Ericson and Ernest Wallace, "Constitution of 1876," accessed December 08, 2017. http://www.tshaonline.org/handbook/online/articles/mhc07
- ¹¹ Anson Jones (January 20, 1798 January 9, 1858) was a doctor, businessperson, member of Congress, and the fourth and last President of the Republic of Texas, sometimes called the "Architect of Annexation". https://tshaonline.org/handbook/online/articles/fjo42
- ¹² Mary Smith Jones (1819–1907) was the last First Lady of the Republic of Texas, as wife of Anson Jones, the last president of the Republic. She was the first president of the newly founded Daughters of the Republic of Texas in 1891. https://tshaonline.org/handbook/online/articles/fjo93
- ¹³ *Harris County Deed Book*, Volume V, Page 418, Ashbel Smith to Mary Jones. County Clerk's Office Records, Diane Trautman, Harris County Clerk. Appendix p 1.
- ¹⁴ The Houston Post. (Houston, Tex.), Vol. 23, No. 6, Ed. 1 Wednesday, January 1, 1908 Page: 10 of 15.
- "Mrs. Mary Anson Jones is Dead." Appendix page 2. https://texashistory.unt.edu/ark:/67531/metapth443369/m1/10/?q=jones
- ¹⁵ When John Bryan died in 1867 the last of the family property to be sold was the 25-acre homestead north of the road at the east end of today's Missouri Street. *Harris County Deed Book*, Volume 011, Page 068, Mary Ann Bryan to H. F. Gillette et al. County Clerk's Office Records, Diane Trautman, Harris County Clerk.
- ¹⁶ "After Bryan died, ... Gillette moved the old chapel from Harmony Grove to the orphanage." The History of Baytown by Margaret Swett Henson. Page 57. (Bay Area Heritage Society, Baytown, Texas; 1985.)
- ¹⁷ When the road from Lynchburg to Shearn (today's Cedar Bayou) was laid out the County Commissioners used the Harmony Grove school house as a landmark. The route is states "...on the north side of Mrs Lang's prairie field nearly direct to the Goose Creek Crossing near Harmony Grove School House, Thence along Mrs. Anson Jones' road to her north gate, thence nearly direct to Shearn on Cedar Bayou." *Harris County Commissioners Court Minutes*, August 19, 1861. Volume B, Page 008. County Clerk's Office Records, Diane Trautman, Harris County Clerk.
- ¹⁸ The Weekly Telegraph (Houston, Tex.), Vol. 25, No. 10, Ed. 1 Wednesday, May 25, 1859 Page: 1 of 4. "Letter from Ashbel Smith". https://texashistory.unt.edu/ark:/67531/metapth236043/m1/1/?q=kemp
- ¹⁹ The Houston Post. (Houston, Tex.), Vol. 23, Ed. 1 Monday, September 2, 1907 Page: 36 of 68. "DePelchin Faith Home, Bayland Orphan Home". https://texashistory.unt.edu/ark:/67531/metapth602686/m1/36/?q=preston
- ²⁰ Bayland High School under C.C. Preston began its third year in 1865. The school for neighborhood children opened shortly after the high school opened in 1863. (Endnote 15).

https://texashistory.unt.edu/ark:/67531/metapth232772/m1/4/?q=bayland

- ²¹ Telegraph and Texas Register (Houston, Tex.), Vol. 6, No. 45, Ed. 1, Wednesday, October 6, 1841 Page: 2 of 4. https://texashistory.unt.edu/ark:/67531/metapth48154/m1/2/?q=school
- ²² Abstracted from *The New Encyclopedia of Texas*. Graduate of Harvard Law School, class of 1846, who came to Goose Creek in 1868, bringing with him some of his former slaves, and wife, Mary Martha Foster Gaillard, a native of Bolling Green, Kentucky. Coming by boat from Natchez, Mississippi to New Orleans on the steamboat "Wild Wagon" and then went to Morgan City [Louisiana] by railroad. From there by boat to Galveston and Hog Island [Goose Creek].
- ²³ Goose Creek Semi Weekly Tribune, (Goose Creek, Texas), Vol 7, No 29, May 12, 1925, p5. Appendix, p 4.
- ²⁴ Ibid

⁸ The Development of Education in Texas © 1925, by Frederick Eby, Ph.D., LL.D., Professor of the History of Education, The University of Texas (The McMillan Company). Page 165.

⁹ "The Constitution of 1876 is the sixth constitution by which Texas has been governed since independence from Mexico was achieved in 1836. It was framed by the Constitutional Convention of 1875 and adopted on February 15, 1876, by a vote of 136,606 to 56,652, and it remains the basic organic law of Texas." *Handbook of Texas Online*, Joe E. Ericson and Ernest Wallace, "Constitution of 1876," accessed December 08, 2017. http://www.tshaonline.org/handbook/online/articles/mhc07

- ²⁹ Ashbel Smith (August 13, 1805 January 21, 1886) was a pioneer physician, diplomat and official of the Republic of Texas, Confederate officer and first President of the Board of Regents of the University of Texas. Appendix, p 7. https://tshaonline.org/handbook/online/articles/fsm04
- ³⁰ Director's School Record for Harris County, Prepared by O. N. Hollingsworth, Superintendent of Public Instruction. Galveston, Texas 1876. http://www.harriscountyarchives.com/Portals/1/Documents/Pathfinders/SchoolrecordsPt1.pdf
 http://www.harriscountyarchives.com/Portals/1/Documents/Pathfinders/SchoolrecordsPt3.pdf
- ³¹ Jones, Mary Smith (1819-1907). *Letter from Mary Jones to Cromwell Anson Jones, October 28, 1875 Page 1.* October 28, 1875. Special Collections, University of Houston Libraries. University of Houston Digital Library. Web. September 5, 2017. http://digital.lib.uh.edu/collection/p15195coll9/item/313/show/311
- ³² Jones, Mary Smith (1819-1907). *Letter from Mary Jones to Cromwell Anson Jones, October 28, 1875 Page 2.* October 28, 1875. Special Collections, University of Houston Libraries. University of Houston Digital Library. Web. September 5, 2017. This reply is on the reverse side of end note 31. http://digital.lib.uh.edu/collection/p15195coll9/item/313/show/312
- ³³Although the School land deed was filed May 4, 1880 the Date if Instrument was January 18, 1879, two days before the Date of Instrument of the deed selling the rest of her land to David Wiggins. The Wiggins deed mentions the school land and the existence of the school in 1876, as well as her comment to her son that she "thought he had already filed it" indicates her intention of donating the land in 1876.
- ³⁴ Harris County Deed Book, Vol 20, page 482, Mary Jones to C.A. Jones. County Clerk's Office Records, Diane Trautman, Harris County Clerk.
- ³⁵ Director's School Record for Harris County, Prepared by O. N. Hollingsworth, Superintendent of Public Instruction. Galveston, Texas 1876. Appendix, p 9.

http://www.harriscountyarchives.com/Portals/1/Documents/Pathfinders/SchoolrecordsPt2.pdf

- ³⁷ In 1866 Gillette was one of a group of men who met in Houston and laid plans for establishing an orphans' home. When, on January 15, 1867, the board of trustees was organized, he was elected superintendent of Bayland Orphans' Home, which he served as manager for fifteen years. After severing his connection with the institution, Gillette spent his declining days at Bell Prairie, where he died on April 25, 1896. https://tshaonline.org/handbook/online/articles/fgi29
- ³⁸ Jones, Mary Smith (1819-1907). *Letter from Mary Jones to Cromwell Anson Jones, October 28, 1875 Page 1.* October 28, 1875. Special Collections, University of Houston Libraries. University of Houston Digital Library. Web. September 5, 2017.
- ³⁹ Director's School Record for Harris County, Prepared by O. N. Hollingsworth, Superintendent of Public Instruction. Galveston, Texas 1876. http://www.harriscountyarchives.com/Portals/1/Documents/Pathfinders/SchoolrecordsPt2.pdf
- ⁴⁰ *Handbook of Texas Online*, Ralph W. Steen, "CONSTITUTIONAL CONVENTION OF 1875," accessed September 28, 2018. http://www.tshaonline.org/handbook/online/articles/mjc05

²⁵ US Census, 1870, Harris Co, TX, Pct. 3, ED 78. Page No. 9 (stamped pg. 492) Subdivision No. 35, enumerated 22nd day of Sept. 1870, Post Office, Cedar Bayou, Reel 1589. https://archive.org/stream/populationschedu1589unit#page/n281

²⁶ The Houston Telegraph (Houston, Tex.), Vol. 39, No. 17, Ed. 1 Thursday, August 28, 1873 Page: 7 of 8. "School Districts of Harris County". https://texashistory.unt.edu/ark:/67531/metapth235054/m1/7/?q=%22school%20districts%22

²⁷ The Houston Telegraph (Houston, Tex.), Vol. 39, No. 16, Ed. 1 Thursday, August 21, 1873 Page: 8 of 8. "Election Precincts". https://texashistory.unt.edu/ark:/67531/metapth235053/m1/8/?q=precinct

²⁸ Gammel, Hans Peter Mareus Neilsen. The Laws of Texas, 1822-1897 Volume 8, book, 1898; Austin, Texas. accessed August 26, 2018, University of North Texas Libraries, The Portal to Texas History.https://texashistory.unt.edu/ark:/67531/metapth6731/m1/1043/

³⁶Director's School Record for Harris County, Prepared by O. N. Hollingsworth, Superintendent of Public Instruction. Galveston, Texas 1876. Circular No. 2. http://www.harriscountyarchives.com/Portals/1/Documents/Pathfinders/SchoolrecordsPt3.pdf

- ⁴¹ Gammel, Hans Peter Mareus Neilsen. The Laws of Texas, 1822-1897 Volume 8, Page: 1,045, book, 1898; Austin, Texas. (texashistory.unt.edu/ark:/67531/metapth6731/m1/1046/: accessed February 28, 2019), University of North Texas Libraries, The Portal to Texas History, texashistory.unt.edu; .
- ⁴² "Goose Creek School House." 29°43.731'N and 94°58.274'W. Google Earth. Imagery Date: Dec 31, 1943. Accessed November 12, 2017. Appendix, p26.
- ⁴³ The Baytown Sun (Baytown, Tex.), Vol. 45, No. 217, Ed. 1 Monday, March 4, 1968 Page: 6 of 15. "Area's Early Day Schools," by Mrs. Bonnie Hazel Martin. https://texashistory.unt.edu/ark:/67531/metapth1062103/m1/6/
- ⁴⁴ Goose Creek Semi Weekly Tribune, (Goose Creek, Texas), Vol 7, No 29, May 12, 1925, p5. Appendix, p 4.
- ⁴⁵ Director's School Record for Harris County, Prepared by O. N. Hollingsworth, Superintendent of Public Instruction. Galveston, Texas 1876. Appendix, p 8.
- http://www.harriscountyarchives.com/Portals/1/Documents/Pathfinders/SchoolrecordsPt1.pdf
- ⁴⁶ US Census, 1880, Harris Co, TX, ED 78. Page No. 20. enumerated 9th day of Jun. 1880, Post Office, Lynchburg, Reel 1309. https://archive.org/stream/10thcensus1309unit#page/n257
- ⁴⁷ Unpublished Memoirs of Dorris Isenhour Peterson (1882-1979); being edited for publication by the Baytown Historical Preservation Association.
- ⁴⁸ Goose Creek Semi Weekly Tribune, (Goose Creek, Texas), Vol 7, No 29, May 12, 1925, p5. United States Geological Survey, 1920, Morgan Point Quadrangle Map USGS Quadrangle map, Texas (Harris County). http://historicalmaps.arcgis.com/usgs/United States Geological Survey, 1920, Morgan Point Quadrangle Map SGS Quadrangle map, Texas (Harris County). https://historicalmaps.arcgis.com/usgs/
- ⁴⁹ School Ledger, Harris County School Records 1889-1894, Location 1030-A-03. School Ledger, Harris County School Records 1894-1895, Location 1030-A-03. Appendix, pp 14-16. http://www.harriscountyarchives.com/Portals/1/Documents/Pathfinders/Pathfinder Schools.pdf
- ⁵⁰ *The Houston Daily Post.* (Houston, Tex.), Vol. 13th year, No. 224, Ed. 1, Sunday, November 14, 1897 Page: 25, Col 6. "Letter from Katie Scoregga, Cedar Bayou Post Office". https://texashistory.unt.edu/ark:/67531/metapth84336/m1/25/?q=%22cedar%20bayou%22
- ⁵¹ *Harris County Deed Book*, Volume 68, Page 449, David Wiggins to Jesse Knowlton. County Clerk's Office Records, Diane Trautman, Harris County Clerk. Appendix p 1.
- ⁵² Harris County Deed Book, Volume 63, Page 389, Jesse Knowlton to Ephraim Taylor. County Clerk's Office Records, Diane Trautman, Harris County Clerk.
- ⁵³ The School Act of 1884 provided for three white school trustees and three colored school trustees elected for the management and control of their respective schools. The colored schools were to be established "upon the written application of ten colored residents of said district having one or more children within the scholastic age". Gammel, Hans Peter Mareus Neilsen. The Laws of Texas, 1822-1897 Volume 9, Page: 583, book, 1898; Austin, Texas. (texashistory.unt.edu/ark:/67531/metapth6729/m1/585/?q=%22colored%20trustees%22: accessed February 28, 2019), University of North Texas Libraries, The Portal to Texas History, texashistory.unt.edu;
- ⁵⁴ *The Galveston Daily News*. (Galveston, Tex.), Vol. 56, No. 83, Ed. 1 Tuesday, June 15, 1897 Page 3 of 8. Harris County Commissioners Court Minutes". https://texashistory.unt.edu/ark:/67531/metapth442289/m1/3/?q=eph+taylor
- ⁵⁵ *The Houston Post.* (Houston, Tex.), Vol. 23, Ed. 1 Sunday, October 13, 1907 Page: 57, Col 4. Letter from a Texan Hap in Goose Creek, Cedar Bayou Post Office. https://texashistory.unt.edu/ark:/67531/metapth602576/m1/57/?q=cedar%20bayou
- ⁵⁶ Harris County Commissioners Court Minutes, Tuesday, June 14, 1898, Volume H, Page 513. County Clerk's Office Records, Diane Trautman, Harris County Clerk.
- ⁵⁷ US Census, 1900, Harris Co, TX, Pct. 3, ED 97. Sheet No 3, enumerated 5th day of June 1900, Reel 1642. https://archive.org/details/12thcensusofpopu1642unit/page/n1051
- ⁵⁸ *Harris County Deed Book*, Volume 167, Page 188, Ephraim Smith to Will Powars. County Clerk's Office Records, Diane Trautman, Harris County Clerk.

The Baytown Sun (Baytown, Tex.), Vol. 33, No. 99, Ed. 1 Monday, September 29, 1952 Page 46 of 96. "Davis is Principle of Colored Schools". https://texashistory.unt.edu/ark:/67531/metapth1041805/m1/46/?q=colored%20unit

⁵⁹ The Houston Post. (Houston, Tex.), Vol. 20, No. 165, Ed. 1 Friday, September 16, 1904 Page: 5 of 12. County School Teachers. https://texashistory.unt.edu/ark:/67531/metapth602814/m1/5/?q=%22County%20schools%22

⁶⁰ Harris County Commissioners Court Minutes, Monday, April 10, 1905, Volume M, Page 162. County Clerk's Office Records, Diane Trautman, Harris County Clerk.

⁶¹ The Houston Post. (Houston, Tex.), Vol. 20, No. 8, Ed. 1 Wednesday, April 13, 1904 Page 4 of 12. School Trustee Elections. https://texashistory.unt.edu/ark:/67531/metapth602922/m1/4/?q=%22school%20trustee%22%20elections

⁶² US Census, 1910, Harris Co, TX, Pct. 3, ED 112. Sheet No 15B, enumerated 6th day of May 1910.

⁶³ The first Colored school in Goose Creek ISD was "the Old Anderson School" which opened in 1921 with Tilly Brown as a teacher. The GCISD Minutes books show no Colored teachers employed by GCISD in 1919 or 1920. The 1920 census shows several black children in the neighborhood to have attended school within the year, but all those families rented and were employed in the oil drilling business, a highly transient population. The July 20, 1920 GCISD Minutes show that the Board approved renting and repairing the Anderson Grocery Store for school purposes. The Dec 22, 1920 GCISD Minutes has an entry approving payment for labor on the Colored School and the Sept 1, 1921 GCISD Board Minutes confirms Tillie Brown employed as a teacher.

⁶⁴ The Baytown Sun (Baytown, Tex.), Vol. 53, No. 197, Ed. 1 Sunday, June 1, 1975 Page: 1 of 20. "First City Teacher Recalls How it was in 1911". https://texashistory.unt.edu/ark:/67531/metapth1104545/m1/1/?q=alice

 $^{^{65}}$ The Houston Post. (Houston, Tex.), Vol. 31, No. 170, Ed. 1 Thursday, September 21, 1916 Page: 9 of 16. "School Officials are Up a Tree". $\underline{\text{https://texashistory.unt.edu/ark:/67531/metapth610176/m1/9/?q=attendance}}$

⁶⁶ The Houston Post. (Houston, Tex.), Vol. 31, No. 171, Ed. 1 Friday, September 22, 1916 Page: 14. "Portable School Building Annex". https://texashistory.unt.edu/ark:/67531/metapth608381/m1/14/?q=portable

⁶⁷ United States Geological Survey, 1920, *Morgan Point Quadrangle Map USGS Quadrangle map*, Texas (Harris County). From the 1916 survey. http://historicalmaps.arcgis.com/usgs/

⁶⁸ The Houston Post. (Houston, Tex.), Vol. 31, No. 313, Ed. 1 Sunday, February 11, 1917 Page: 10 of 50. Big Gasser Gave Kiddies Vacation". https://texashistory.unt.edu/ark:/67531/metapth609133/m1/10/?q=gasser

⁶⁹ *The Houston Post.* (Houston, Tex.), Vol. 34, No. 171, Ed. 1 Sunday, September 22, 1918 Page: 38 of 55. "Heavy Enrolment at Goose Creek School". https://texashistory.unt.edu/ark:/67531/metapth608144/m1/38/?q=goose%20creek

⁷⁰ Goose Creek ISD, Minutes of the School Board Meetings, 1919-1920, August 15, 1919.

⁷¹ Goose Creek ISD, Minutes of the School Board Meetings, 1919-1920, October 29, 1920.

⁷² Grammar schools were established in an old blacksmith shop at Evergreen in 1919, at Anderson's Grocery Store (Middle Town) in Jul, 1920, at Faulkner Building (Middle Town), at Derrick Store Oct 29, 1920, and the Methodist Church (Middle Town) July 18, 1921. A two-room school house was also approved for Middle Town in Jul, 1921. *Goose Creek ISD, Minutes of the School Board Meetings, 1919-1920*, see dates as listed.

⁷³ Goose Creek Gasser. Goose Creek Texas, September 10, 1921, Volume 3, Number 32, page 1.

⁷⁴ A 6-room former oil field bunkhouse was donated by Ross Sterling and converted to use as a school. It came to be known as "The Old Barn" and was located at the corner of Commerce and Sterling Streets in present day Baytown. "Five grades were still meeting in "the barn" during the 1922-23 school year while they were waiting for the completion of the new Anson Jones Elementary School. Teachers were Miss Virginia Cook, Miss Edna DeWitt, and Mrs. Smith for the first grade; Miss Mary L. Stewart and Miss Fannie Terrell, second, Mrs. J. F. Crawford and Miss Nan Webb, third, Misses Irene Brooks, Susan Dobbs, and John Edna Palmer for the fourth grade, and Miss Elizabeth Martin, Mr. Finis Lowe, and Mr. Long for the fifth grades. Later, in 1922, teachers were required to be "At least twenty years old, no bobbed hair, and a first-class certificate." *Reading, 'riting, 'rithmetic ... A Brief History of Education in Harris County, Texas*: 2015 MSS. By Trevia Wooster Beverly.

⁷⁵ Goose Creek Gasser. Goose Creek Texas, September 10, 1921, Volume 3, Number 32, page 1

⁷⁶ Goose Creek ISD, Minutes of the School Board Meetings, 1919-1922, September 1, 1921.

 $\underline{\text{https://texashistory.unt.edu/ark:/67531/metapth609469/m1/1/?q=\%22goose\%20creek\%20independent\%20school\%20district\%22}$

⁷⁷ The Houston Post (Houston, Tex.), Vol. 40, No. 12, Ed. 1 Wednesday, April 16, 1924 Page: 1. "New School Head is Native Texan".

⁷⁸ Goose Creek ISD, Minutes of the School Board Meetings, 1919-1922, February 8, 1922.

⁷⁹ "Goose Creek School House." 29°43'43.92"N and 94°58'16.26"W. HistoricAerials. 1966. Accessed Aug 27, 2018. https://www.historicaerials.com/viewer

⁸⁰ Childhood memories of Chuck Chandler and George Edwards.

⁸¹ Harris County Commissioners Court Minutes Book, Vol O, page 126, February 13, 1908.

⁸² Harris County to GCISD, 1926, Harris County, Texas Deed Book Vol 676, p693 et seq. Appendix, p 20-21.

⁸³ GCISD to Tyrell-Garth Investment Co, 1928, Harris County, Texas Deed Book Vol 773, p460 et seq.

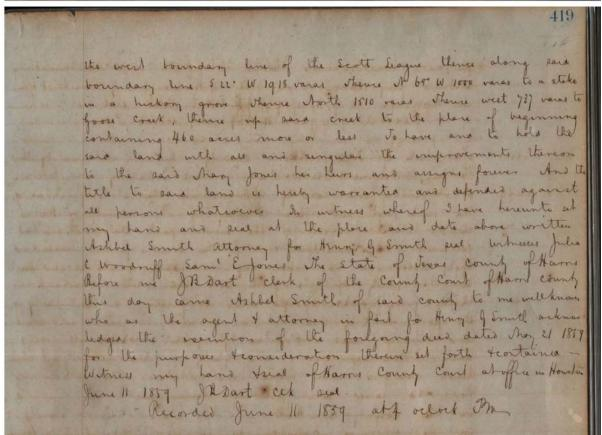
⁸⁴ Tyrell-Garth Investment Co to B. Hunter, 1931, Harris County, Texas. *Harris County Deed Book*, Volume V, Page 418, Ashbel Smith to Mary Jones. County Clerk's Office Records, Diane Trautman, Harris County Clerk. Book Vol 855, p219 et seq. Appendix, p 22-25.

⁸⁵ Appendix, p 27-28.

⁸⁶ 4544 Interstate 10 East, Baytown, Texas 77521. 281.420.4800. Mailing Address: P.O. Box 30, Baytown, Texas 77522. GCCISD webpage: http://www.gccisd.net/

⁸⁷ Goose Creek Consolidated Independent School District, Wikipedia (accessed December 9, 2017. https://en.wikipedia.org/wiki/Goose Creek Consolidated Independent School District

a Smith County of Harris State of Jereas M by atty these presents that Ashbei Smi	oy 21 1879 know ale men by
of show written in vistue of a my fones to me on the day of by of Nempher and state of Jenn	Henry 9 Smith of the city
of instructions from early the suderation of the sum of his has been paid to early through	of ten hundred dollars which
now of the county of Harns convened and delivered and delivered and hary	by these presents do sell comey
as head hunters situated on country of Harris and bounded	as follows Reginning at a
stake at the mouth of a creek about to varas above the whiting begge thence running	up saw gully to its head
a stake in an old road the the beginning - thence S 62° E 826	t is 200 varies distant from



Harris County Deed Book. Volume V, Page 418. H.G. Smith by Atty to Mary Jones

In January, 1858, Dr. Jones died, and on January 29 of the same year, just fifteen years after moving to the farm in Washington county, his widow and her four children moved to Galveston, where they lived nearly one year. In December, 1858, they moved to a farm in Harris county situated on Goose creek, about ten miles from Lynchburg. From here the eldest children were sent to school in Galveston until the beginning of the civil war in 1861, when a school was established at a short distance by Mr. and Mrs. kemp, who were in turn succeeded by Mr. Preston, who had a flourishing school there for some years.

The Houston Post. (Houston, Tex.), Vol. 23, No. 6, Ed. 1, January 1, 1908 Page: 10

We learn from our friend Dr Smith that a new post office has been established at Hageman's Landing, named Baytown. The crops of that section are very promising. A school under charge of Mr and Mrs Kemp is to be opened in that neighborhood. There are pupils enough there to make a full school.

The Weekly Telegraph (Houston, Tex.), Vol. 25, No. 10, Ed. 1, May 25, 1859 Page: 1

tary.

Bayland Orphans' Home.

Bayland Orphans' home, for the care and education of orphan children, is situated in the northern edge of the city limits While the buildings are not fine, they are commodious and comfortable. The home owns about thirty-four acres of ground which are planted in fruit trees, vegetables etc.

The boys are required to assist in the work of the farm, outside of school hours, and the girls are taught to sew and do housework

There is a well conducted school on the place where the children have all the advantages of the city school system for the full term.

full term.

It was during the war between the States that Mr. John L. Bryan of Bayland brought Rev. C. C. Preston from Louislana as a private tutor to his children, but soon he became teacher for all the children in that district, using the Harmony Grove such oil and church building for the purpose. Being a man of tenderest feeling and leading a life so closely allied to that of the children, his thoughts were constantly with the children. his thoughts were constantly with the enddren of the community who had been made orphans by the war, and so he conceived the idea of founding an orphan asylum.

The home was started as an orphanage for the children of the Confederate dead, private individuals giving tracts of land and other property for the endowment of the institu-tion. In 1866 Mr. Preston presented a peti-

tion to the legislature asking for a charter tion to the legislature asking for a charter to incorporate the home, calling it "Burland Orphans' Home," and the act was passed, naming as trustees Hon. W. P. Ballinger of Galveston, Dr. J. S. Bryan of Houston, Colonel M. S. Munson of Brazoria county, H. F. Gillette of Bayland, John T. Brady, Colonel Ashbel Smith of Evergreen and Colonel T. H. Merriman of Galveston.

In 1888 the home was removed to Houston and its charter renewed for a term of fifty vears.

As early as 1856 lands were set aside by the State for an orphan asylum, and in 1873 a part of these lands had been given to the Eayland home. The sale of part of the lands and donations from Houston en-abled the trustees to buy a thirty-five-acre

tract of and two and a half mass north of tract of and two and a triff mass north of the court house, for which they had \$15,000, and a large airy busing it. Mr. J. W. Fagua assumed the restrict super stenders and like legia In Product as matron, with characteristic generative would receive the wants of her so in it supply her very few wants call the table the remainder

she left with the house Willie the house with the house so stated in Heisten and Harrs county he tristers have not shut the horse in the faces of any from the outside which have a kell trivided for As a cutter of int, severally respectively. outside have been ared for in the incide

The tented of trustees is compast. R.
M. hard president J. V. Dead as energy;
R. B. Baer, L. M. Rich, Willia Car Stian,
L. W. Faylor and J. Seph. F. Nieve.

The Houston Post. (Houston, Tex.), Vol. 23, Ed. 1 Monday, September 2, 1907 Page: 36

SEMI-WEEKLY TRIBUNE—HUMBLE DAY NUMBER

CREEK'S SCHOOLS

By. J. S. Spratt

By. J. S. Spratt

Public schools have had a stormy career in Texas. Neither Spain nor Mexico made any effort to create schools in Texas. In fact, one of the main reasons for Texas declaring herself independent of Mexico was because the mother country had failed to fulfill her promise to establish public schools for the American settlers who had moved their homes to Texas. So, the makers the constitution of the Long-star Republic saw to it that privision was made in the document for a public school system. President Lamar, the author of the statement, "Cultivated mind is the guardian genius of democracy—. It is the only dictator that freemen adaptanced and

cracy—. It is the only dictator that freemen acknowledge and the only security freemen desire," was responsible the only security freemen desire," was responsible more than any other for the early South again threw things into schools in Texas. He saw to it a state of confusion. Goose that the congress of the republic set aside thousands of acres of land in each county for schools.

Progress even with this assistance was very slow but with
the blessings of statehood the
schools of Texas were just beginning to develop when the strife
between the North and the school ever conducted in this
ing.



J. C. INGRAM



Goose Creek and had been used by the Confederate troops garrisoned there during the war. Miss Gailliard conducted a private school in this building unjuit 1874 or 1875 the state opened a public school with Miss Gailliard as teacher and in the same building.

Later the location of the building was given by the time school year but the census was taken, showing less than a hundred children of scholastic age, but by the time school opened by the time school opened to the consultance of the building was changed from the shore but by the time school opened to the consultance of the building was changed from the shore but to the consultance of the building was changed from the shore but to the consultance of the building was changed from the shore but to the consultance of the building was changed from the shore but to the consultance of the c

Later the location of the building was changed from the shore buck to a plot of ground between in the fall there were something Goose Creek and Pelly. This like five hundred children here, was done about the beginning of the eighties. The plot of ground done at once. Subscriptions were was on or very near the Anson raised among the people and esforted from the Goose Creek school lare pecially among the oil companies of the Goose Creek school lare the school and the people and esfound the ground the school lare the school and the school lare t

place. This was a private school trict. The state legislature pass—fore 1922 closed, the corner stone taught in an old two room house ed a bill making two districts and of the high school building was which stood at the mouth of since that time things have laid and in March 1923 the building was occupied for the first moved in a rapid pace but still ing was occupied for the first (C

served as the school until oil developments began to bring more people here. Just a little to the west of the rode grounds today is seen a small frame house and this house is the old school building.

The first house to be used in the later years was down on the lay about 1913 or 1914. Shallow oil had brought several families who had settled along the bay. A small frame building was rerected there and used for a while.

Goose Creek Independent School District was formerly a part of the Cedar Bayou district, but about 1918 there were louding was rented in Pelly and later even the Y. M. C. A. building was used.

Mr. Crawford was elected superintendent and realizing like many others, that something was turned through in the later years was down on the bay about 1913 or 1914. Shallies who had settled along the bay. A small frame building was erected there and used for a while.

Goose Creek Independent School District was formerly a part of the Cedar Bayou district, but about 1918 there were down as soon started. Be-

(Continued on next



GRAMMAR SCHOOL BUILDING, GOOSE CREEK



R. M. GROVER Principal, Baytown School

ers and the principal run this plant.

The science department is just about the best equipped department of the high school. It contains about \$5,000.00 worth of equipment and is surpassed by few if any high school laboratories in the state. Closely on the heels of the science department is the home economics division which is also well equipped. The commercial department runs the other two sections a close third. There are in the neighborhood of a thousand volumes in the high school library representing an expenditure of \$\$1500.00. This is one part that the entire community could help lant and equipment represents an expenditure of about \$\$2500.


style of architecture. The Barbon building contains four well equipped rooms also an office and book room.

Largest of all the buildings, is the grammar school. This structure howses almost a thou principal, a room for the board of directors and the principal run this plant.

The science department is just about the best equipped department of a contains the future to provide for about the best equipped department of a contains the future to provide for about the best equipped department is just about the best equipped department is about the playerment is about the playerment



R. J. ALSUP



Uneeda Hotel MODERN

Reasonable Rates for Room and Board

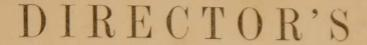
PELLY, TEXAS

W. C. Mayfield, - Proprietor

School Districts of Harris County. The Board of School Directors have passed resolutions, dividing the County of Harris into ten School Districts, as follows: Resolved, That in compliance with Section 14 of the new School Law, passed May 22, 1873, this County be divided into ten School Districts, bounded as follows: First District-All of Third Ward. City of Houston. Second District-All of Fourth Ward, south of Buffalo Bayou. Third District-All of Fourth Ward, north of Buffalo Bayou. Fourth District-All of First Ward, city of Houston. Fifth District-All of Fifth Ward, City of Houston. Sixth District-All of Second Ward, City of Houston. Seventh District-Justice's Precinct No. 2. Eighth District-Justice's Precinct No. 3 Ninth District-Justice's Precinct No. 4. Tenth District-Justice's Precinct PROBATILITIES.

JUSTICE'S PRECINCT NO. 3 (S. S.ASHE, J.P.) Election Precinct No 1, begins at San Jacinto river, at Lynchburg; thence down the channel of said river to the mouth of Goose Crack (Bayland); thence up said creek to its head; thence on a line due north to the Texas & New Orleans Railway; thence up said road to Carpenter's Bayon; thence down said bayon to its mouth, and down Buffalo Bayou to Lynchburg. and registering place at Tomkin's store, Lynchburg. Presiding officer, A. P. Tompkins. Election Precinct No. 2—Begins at the mouth of Goose Creek (Bayland) San Jacinto River; thence down that giver to the mouth of Ceder Bayon; thence up Cedar Bayon to the Texas and N. O. Railway; thence along said road to the east boundary of Election Presinct No. 1; thence with said line south to the head of Goose Creek; thence down said creek to place of nace of the state Laurence

- (L) The Houston Telegraph (Houston, Tex.), Vol. 39, No. 17, Ed. 1, August 28, 1873 Page: 7
- (R) The Houston Telegraph (Houston, Tex.), Vol. 39, No. 16, Ed. 1, August 21, 1873 Page: 8



SCHOOL RECORD

Harris a county,

STATE OF TEXAS,

DESIGNED TO ESTABLISH

A UNIFORM METHOD OF KEEPING THE RECORDS OF THIS COUNTY,

AS REQUIRED BY THE CONSTITUTION.

PREPARED BY

O. N. HOLLINGSWORTH,

Superintendent of Public Instruction.



GALVESTON, TEXAS:
"News" Book and Job Printing Establishment.
1874.

Miscellanions Orders -

Description and Boundary of this School District.

Vo. ____County.

Miscellaneaux Orders.

made by the

locusty Endge of Harris bounty
relating to

Public Schools
Unring the Scholastic Years

keginning

Leftember 1st, 1876-

Hauston, Oct. 16-1876.

bol. Ashbel Smith, bapt. E. W. Haylor and Prof. Korace belook, are hereby appointed as a Board of School Ex-aminers for this bacuty, for this Scholastic feat - b. Austangoned baunty Indge

Description and Boundary of this School District,


County.


Lug. 9-1877 Miss Linea & Gailland.
Lug. 4-1877 Mayo V. Dute-

No.

November 22-1876.

The Retition of Gilbert Brooks, J. S. Tabl and others - procents and guardians - of Grace lereck asking the Establishment of a school Community of that place, and the list of children accompanying the laure being exarrived, and being satisfied that hard petitron is in good faith, the establishment of laid School Community is approved and Sauctioned, and the same is designated as "Tooke lenet School Community to 9"; Jesse Brooks, He. H. Gillette and La Sayette W. Jones are appainted trustees for Said School Community. And it further appearing that had School Community has a behalf house of Sufficient lege to accountedate the nom. her of children reported, the hour of thirty lenew of roadalland (\$34.00) is opportroved and derected to be enedited to hard School Community as to pro note of the available school fund for this scholastic year - Addending an additional Russof, 250 is apportioned said lauremente - total & 34th -





Jones, Mary Smith (1819-1907). Letter from Mary Jones to Cromwell Anson Jones, October 28, 1875 - Page 1&2. October 28, 1875. Special Collections, University of Houston Libraries. University of Houston Digital Library. Web. September 5, 2017.

Mot. On the har Record April 201 1880 at of oclock AM and Recorded Way 4th, 880 at 11 oclock all

Hently Jour The Veate of Geras Montgomery County, Show all men by these Do | Deed presents that I. Meany Jones of said County in consideration of between four one dollar to me faid and for other good causes and considerations Co Judge have given granted and released and by these presents do give grant and belease unto la Anson foned County Judge of Hamil County Texas, and his succession in office in trust for public free Lehrol purposes for the benefit of the white children of the neighborhood the following land in Narrie County Theas. towit: one and one half (1/2) agrees of land out of the Harry Miting grant, part of my homestead place, and out of the South East do her o posid tobet, I to be taken in the most convenient shape and so as to include the present school house standing on said tract about dix hundred yards to the eactivard of my former divelling houses & aid one four halfacres to betaken out of the composithe tract I to be bounded on the South bythe worth drive of a thack o fland, sold by me to Cast Thomas Chief in 1869 man belongerly to Mers Franch, and on the east by the lands of las Athbel Quito, to gether with all and sugular the. rights menters beneditaments and apporteness to the some belonging or in anywise incident or appertaining. To have and to to hold all and singular, the premises above mentioned unto the said to Auxon Hours, llowity Indge and his successors in offer intrustral agoresaid forever Mitness my hand at Millis Texas, this 18 days of January 1879. Mary Jones Deal State of Quas Montgongry County Defore met Prohands de a Notary Public in and for Montgomer County State of Veras duly qualified in term of the land this day come and personally appeared Mers Mar fones of the County of obesaid, tome personally known, who

acknowledged, the execution of the above and foregoing deed of conveyance bearing date farehay 18 1879 and delivered the dame she by the furtire and consideration

therewalt forth and contained Tiven underany hand and office alpeal at my office in Milles Mortgogreny Con

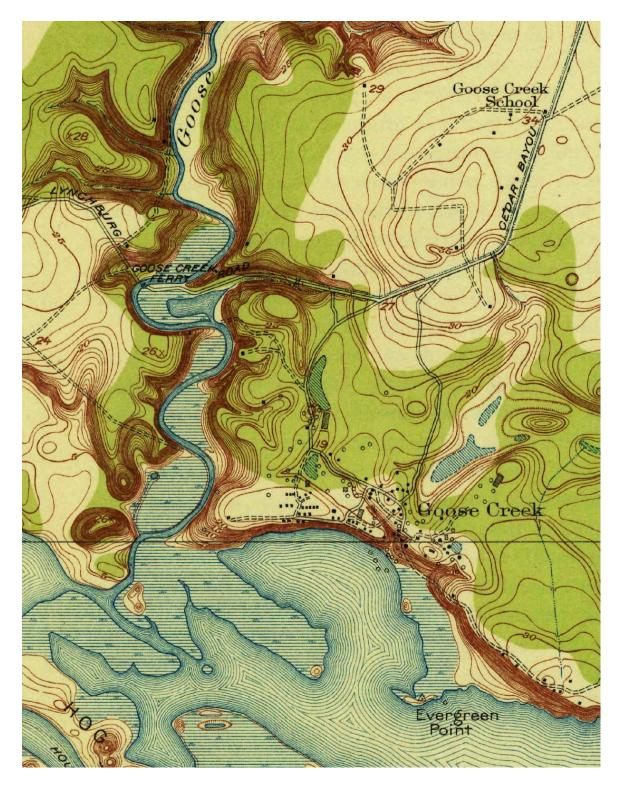
Visas, this Twenty fifth days from any one than Lands eight hundred and several books of Origh and several Notary Public Shouts or and several several several

20/ Deed

Harry Milingly Scott Ry Janes J. Moter Ry State of Texas Harris County Tield notes of a survey of one and one half. acres of land out of the last side of the "Nead Twarters survey which is a part of a league originally granted to Harvey Whiting situated on the waters of Forse creek of thib utary of San Grenito Bay and about finiled eastwardly from the Chits of Moneton. Alguning at the H. E. corner of 112 acres previous by sold to Thomas Chubb and nion owned by Mere Frank. Thense O. M. W. W. alongther Franks North line to a stake. Thence M 2B & 16 4 ws to a stake. Therex 170 6 6 box to a stake in the east line of Harry Whiting league ouvest line of the Pott league Thence of 24 M Mo 4 as alty the Scott and whiting line to the place of beginning filllefice Leo Durveyor of H.C. Surveyed Nov. 27th 1849.

Tiled for Record April 28 th 1880 at 10 50 clock little and Recorded May 4th 1880 at 250 clock little The Hors The Otate of Texas Country of Harris Know all men by these presents that Level in consideration If Den Dollars to me find by the Otate of lines have granted bargamed kold and released and by these plesented grant bargain kell and peleas unto De huson Jones theef frates described land and premies lying and being situated in the Country of Harris Devas and growth five eights of a mile North Kurwing as fant of the Warren lot and more factivalenty Known

as Block wirniber approx (Mid Land put by Mess Of Have and Colydia. said but is strate on the South sail corner of and Block humber for franks from the text with the fact of the fact of

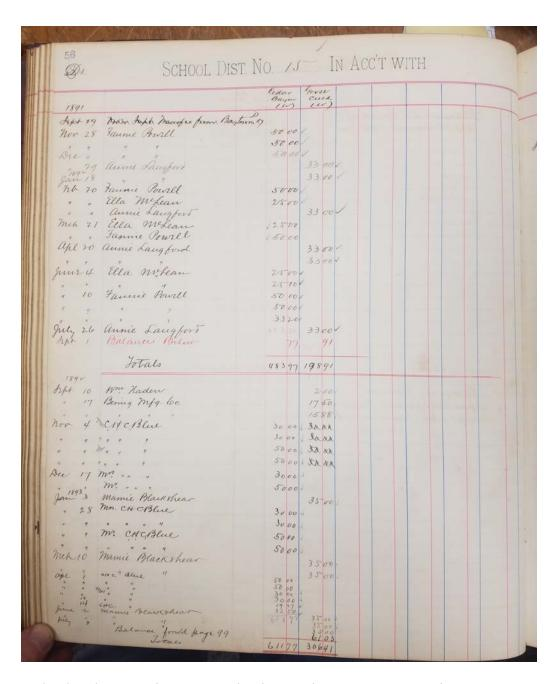


United States Geological Survey, 1920, Morgan Point Quadrangle Map SGS Quadrangle map, Texas,

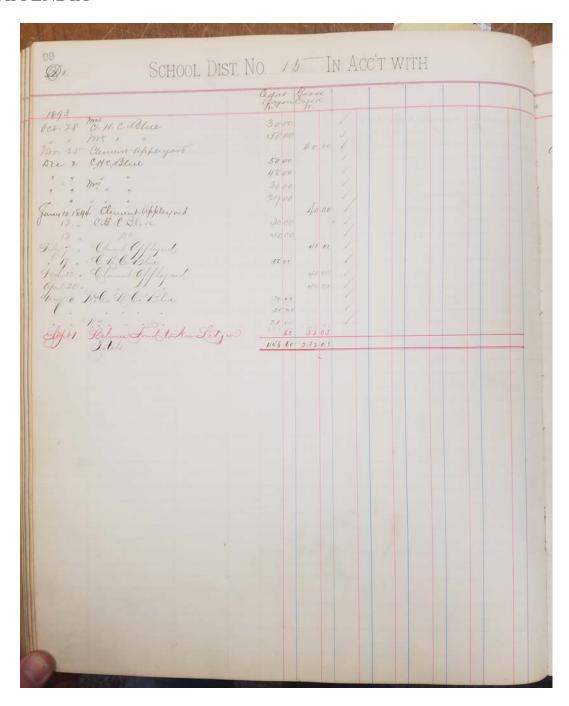
Map data was based on the 1916 survey. Note the 1886 location of the schoolhouse.

1889	Bayon (W)	
Ott. 5 Jno. m. Bell Lea	5000V	
Nov. 4 " " "	50001	
DEC. 7 " " " "	5000	
DEC. 7 " " " " " " " " " " " " " " " " " "	50 00	
tet. 19 "	5000	
mich I'v Itella merrusken	3500	
. 25 g. m Bull .	50001	
ape. 19 " " "	5000	
May to Stella Weracken ,	3500	
" 24 Jus. m. Bill "	35001	
o sy fuo, in well	80004	
June 28 " " " " " "	5-0004	
July 12 Stella McCracken "	3500	
1 1 X 1 X 1	35001	
Sept 6 Order 14. B. Cline		
Pausse to Gove Curk DIV Balances Famuard Page 18	<i>- " ' ' ' ' '</i>	
Totals	5- 477 201	
oct 18	45477 17901	
1890 Shelly Main	5000V	
nor 8	5000	
Die 23 . "	5000	
926 14 1	5000	
mel 14 " "	5000	
may 30 Jeles J teath	5000	
	5000/	
hine 20 Stilla melracken	3340	
	3340	
July 15 Giles of Leath	5000	
	5000	
ang ig Heller Webacker	3 33 yo	
	33 yo	
7 7	3340	
	72.7	
57		
Balances For Page 56	1477 01	
7/		
Wals	46477 16701	
	1/1/1	

School Ledger, Harris County School Records 1889-1894, Location 1030-A-03



School Ledger, Harris County School Records 1889-1894, Location 1030-A-03



School Ledger, Harris County School Records 1889-1894, Location 1030-A-03

SCHOOL OFFICIALS ARE "UP A TREE"

Goose Creek District Presents Some Novel Questions.

Attendance Increased 200 Per Cent, Building Is Too Small and Lone Teacher Can't Find Boarding House.

School officials of school district No. 15 are "up a tree" regarding the Goose Creek school. There are too many pupils and too little money for the school.

Last year the highest attendance at the Goose Creek school was 20. Only one teacher was employed, of course, and she was paid \$55 a month.

When the school census was taken it was found that only half of the children of school age were attending. There should have been 33, and the census was put down at that figure.

When the school opened Monday, Miss Cora Lazenby, the teacher, sat at her desk and welcomed 60 bright shiny faces at the Goose Creek school, more than a 90 per cent increase over the school census for that school and just exactly 200 per cent increase over the attendance last year.

HARD TO FIND A BOARDING HOUSE.

To make matters worse, it was almost impossible to find a boarding place for Miss Lazenby. Owing to the influx of people and the feverish anxiety of those already there to strike oil, there are no boarding houses. Last year the teacher had no difficulty in finding a place to board. Everybody wanted her.

board. Everybody wanted her.
This year, though, it seemed that no one wanted her because they had other things to do or because they were already filled to 'the overflowing with boarders.
From house to house went John M. E2-

gore, secretary of the board of trustees of district 15, trying to find a place for Miss Lazenby. Finally, one family consented to take her until they found another place.

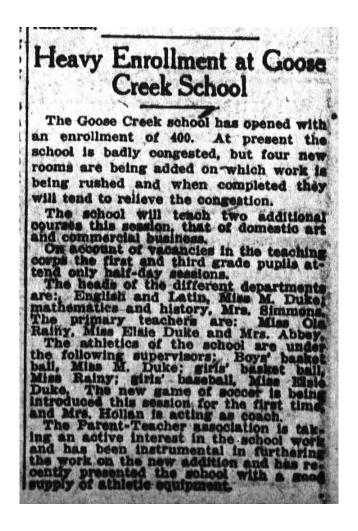
NECESSARY FOR CHILDREN TO GO TO CEDAR BAYOU SCHOOL.

Mr. Kilgore said that some of the children of the Goose Creek territory have already started to the Cedar Bayou school, four miles distant, on account of the lack of accommodations at home. Most of the new children at Goose Creek have moved from Humble, where there is school money for them, but they can not take it with them to Goose Creek. Furthermore, they can not go back there to take advantage of it.

Strange to relate, though, County School Superintendent Lyle says that there is no noticeable falling off in the school attendance at Humble.

The trustees of district 15 are trying to find some plan to remedy school conditions. Mr. Kilgore called on Superintendent Lyle Wednesday afternoon and the superintendent promised to assist them in finding some kind of relief, although, he confesses, he is at a loss as to where to go to find it.

The Houston Post. (Houston, Tex.), Vol. 31, No. 170, Ed. 1, September 21, 1916 Page: 9



The Houston Post. (Houston, Tex.), Vol. 34, No. 171, Ed. 1, September 22, 1918 Page: 38

Prof. J. F. Crawford announces that school will begin Monday, September 19, and asks that all children bring their report cards. He also states that all children up to and including the fourth grade will be required to go to the nearest school to their homes. Middle Town children above the fourth grade will attend the New Town school. The 7th grade and high school will at the Y. M. C. A. building.

Goose Creek Gasser. Goose Creek Texas, September 10, 1921, Volume 3, Number 32, page 1

2

1

5 6

7 8 9

10 11

13 14

15

12

16 17 18

19 20 21

22 23

24 25

27 28

26

29 30

32 33

34

31

35 36 37

43 · 44 · 45

42

46 47

48

records of Harris County, Texas, and being the same property conveyed by Mrs. R. Z. Myrick, of Harris County, Texas, unto the said A. E. Dawson and recorded in Vol. 649, page 424, Deed Records of Harris County, Texas, and being dated April 5th, 1926.

To have and to hold the above described premises, together with all and singular the rights and appurtenances thereto in anywise belonging, unto the said Robert Henry Morris, his heira and assigns forever, and I do hereby bind myself, my heirs, executors and administrators, to warrant and forever defend, all and singular the said premises unto the said Robert Henry Morris, his heirs and cassigns, against every person whomsoever lawfully claiming or to claim the same or any part thereof.

Except Taxes for 1926

which are assumed by the purchaser.

But it is expressly agreed and stipulated that the Vendor's Lien is retained against the above described property, premises and improvements, until the above described note, and all interest thereon, are fully paid according to its face and tenor, effect and reading, when this deed shall become absolute.

Witness my hand at Houston this 20 day of July A. D. 1926.

A. E. Dawson

The State of Texas, County of Harris.

Before me, E: N. Mills, Notary Public in and for Harris County, Texas, on this day personally appeared A. E. Dawson, known to me to be the person whose name is subscribed to the foregoing instrument, and acknowledged to me that he executed the same for the purposes and consideration therein expressed.

Given under my hand and seal of office this 20 day of July A.D. 1926.

E. N. Mills, Notary Public in and for Harris County, Texas. (Seal)

Filed for record Dec.1,1926 at 8.10 o'clock A.M. Recorded Dec.1,1926 at 2.55 o'clock P.M.

Albert Luxull Clerk County Court Harris County, Texas By M. Bollac Seputy

No. 262868

Harris County, Texas, By County Judge.

The State of Texas, County of Harris.

To

B.C. Morgan, et al, Trs.

Know all men by these presents.

Deed.

That I, Norman Atkinson, County Judge of Harris County, Texas, pursuant to an order of the Commissioners' Court of Harris County, Texas, and by authority vested in me as County Judge of said County, for and in consideration of one (\$1.00) dollar and other good and valuable considerations, to me in hand paid, the receipt of which is hereby acknowledged, have granted, sold and conveyed and by these presents do grant, sell and convey unto B. C. Morgan S. A. Jordan, W. Y. Harvey, N. Dd Stiles and Dr. F. L. Robbins, the Board of Trustees of the Goose Creek Independent School District, and to their successors in office forever, the following described plot or parcel of land, lying and being situated in Harris County, Texas, One and one-half (1-1/2) acres of land out of the "Headquarters Survey" which is a part of a league originally granted to Harvey Whiting, situated on the waters of Goose Creek, a tributary of San Jacinto Bay, and being about 28 miles eastwardly from the City of Houston, in Harris County, Texas, described by metes and bounds and follows: Beginning at the N. E. corner of 112 acres previously sold to Thomas Chubb and now owned by Mrs. Frank; thence 3. 73 W. 66 varas along Mrs. thence N. 22 E. 164 varas to a stake; Frank's north line to a stake; thence N. 73 E. 66 varus to a stake in the east line of the Harvey Whiting League and on the weet line of the Scott League; thence S. 22 W. 164 varas along the Scott and Whiting line to the place of beginning. The land herein conveyed being the same land conveyed by deed from Mary Jones to C. Anson Jones, County Judge of Harris County, Texas, and to his successors in office, dated January 18th, 1879, said deed being recorded

27

28

29

30

31

32 33

34

35

36

37

38

39

40

41

42

43

44

45

46

47

48

in volume 20, pages 481-82 of the Deed Records of Harris County, Texas.

To have and to hold the above described premises, together with all and singular the rights and appurtenances thereto in anywise belonging, unto the said B. C. Morgan, S. A. Jordan, W. Y. Harvey, N. D. Stiles and Dr. F. L. Robbins, the Board of Trustees of the Goose Creek Independent School District, and to their successors in office, as aforesaid, forever, in trust for the use and benefit of the Public Free Schools.

Witness my hand at Houston, Texas, this the 25 day of October A.D. 1926.

Norman Atkinson, as County Judge, Harris County, Texas._

The State of Texas, County of Harris.

Before me, a Notary Public in and for Harris County, Texas, on this day personally appeared Norman Atkinson, County Judge of Harris County, Texas, known to me to be the person whose name is subscribed to the foregoing instrument, and acknowledged to me that he executed the same for the purposes and consideration therein expressed, and in the capacity therein stated.

Given under my hand and seal of office, this the 25 day of October A.D. 1926.

F. W. Waechter, Notary Public in and for Harris County, Texas. (Seal)

Filed for record Dec.1,1926 at 8.10 o'clock A.M. Recorded Dec.1,1926 at 3.30 o'clock P.M.

Albert Towns Clerk County Court, Harris County, Texas, By M. Donuty

Deputy

No. 262869

The City of Houston, Texas, By Mayor Pro Tem To

Mrs. Paul Jones

Special Warranty Deed

The State of Texas, County of Harris. Know all men by these presents: That the City of Houston, Texas, a municipal corporation, acting herein by its Mayor, Pro Tem H. A. Halverton, and its Assistant Secretary, C. E. Belk, for and in consideration of the sum of one dollar to it in hand paid by Mrs. Paul Jones, the receipt of which is hereby acknowledged and the assumption and agreement to pay by the said Mrs. Paul Jones of any paving charged for pavement in front of the property herein conveyed, has granted, sold and conveyed, and by these presents does grant, sell and convey unto the said Mrs. Paul Jones of Harris County, Texas, that certain tract, piece or parcel of land described as follows, to-wit: Forty (40) square feet of land being a part of Hogg Bark adjoining fractional lot #63 of Fright Wrightwood Addition out of the John Austin Two Desgue Grant, north side of Buffalo Bayou, Houston, Harris County, Texas, and being more particularly described as follows: Beginning at the grantee's southeast corner on the south line of said fractional lot #63; thence north 79 deg. 07' west along the south line of said fractional lot #63 a distance of 34.6 feet to a point on the proposed south line of Quitman Street formerly known as Manfferd Street, said point being the beginning point of a curve having a radius of 236.7 feet; thence in a southeasterly direction along said curve being a curve to the right having a radius of 236.7 feet a distance of approximately 35 feet to a point on the grantee's east line thence north 2 deg. 09' east along said projection projected south 2 deg. 09' west; of the grantee's east line approximately 2.5 feet to place of beginning. To have end to hold the above described premises, together with all and singular the rights and appurtenances thereto in anywise belonging unto the said Mrs. Faul Jones, her heirs and And the City of Houston, Texas, does hereby bind itself, its successors and assigns to warrant and forever defend all and singular the said premises unto the said Mrs. Paul Jones, her heirs and assigns, against every person whomsoever claiming by, through or under it, and no further. In witness whereof, said City of Houston, Texas, has caused this instrument to be executed by its

Mayor Pro Tem and to be attested by its Assistant Secretary and its corporate seal hereunto

No. 518700

H.C.Tyrrell, et al

. 31

To

Benjamin Hunter, Jr.

Deed & Map

The State of Texas, County of Harris Know all men by these presents: That Tyrrell-Garth Investment Company and H. C. Tyrrell of the State of Oklahoma, Thomas Garth and J. W. Garth Jr., of the County of Harris and State of Texas the members of said concern for and in consideration of the sum of two hundred and fifty (\$250.00) dollars cash to them in hand paid by Benjamin Hunter, Jr., the receipt of which is hereby acknowledged and confessed, have granted, bargained, sold and conveyed and by these presents do grant, bargain, sell and convey unto the said Benjamin Hunter, Jr., of the County of Harris and State of Texas, all that certain lot tract or parcel of land located and situated in the County of Harris and State of Texas in the Harvey Whiting Survey out of the one and one-half acre school tract described in deed from Mary Jones to C. Anson Jones recorded in vol: 20 pages 481 and 482 of the Harris County deed records and more particularly described by metes and bounds as follows:

Beginning at the Northeast corner of a tract of 112 acres conveyed by Mary Jones to Thomas Chubb

by deed dated on or about June 13, 1862 and recorded in Vol. Z page 378 of the Harris County deed records to which reference is made; thence North 22 deg. east to the intersection of this line with the east line of what is known as the Goose Creek-Pelly Road, which road was within recent months paved with concrete by Harris County; Thence along the east side of said Goose Creek-Pelly paved road in a general south and southwesterly direction curving to the right, to

12 13 14

17 18

21 22

20

24 25 26

27 28 29

30 31 32

33 34 35

36

37 38 39

41 42 43

40

45 46

the right to a point where the east or southeast line of said road intersects the south line of said school tract described as aforesaid in deed recorded in vol. 20 pages 481 et seq of Thence North 73 deg. east along the south line of said 13 the Harris County deed records; acre school tract to the place of beginning at 2" pipe and 1" bolt all as per map or plat of survey made by J. S. Boyles on or about September 19, 1930 a copy of which is attached hereto and made a part hereof; and being a part of the said la acre school tract conveyed to grantors herein by deed dated on or about April 9, 1928 and recorded in vol. 773 page 460 of the Harris County deed records the promises intended to be conveyed hereby being all that portion of said 12 acre school tract which lies east and/or south of the said Goose Creek-Felly paved road as the same is now located, upon the ground, together with all improvements thereon situated. To have and to hold the above described and conveyed lands and premises, together with all and singular the rights and appurtenances thereto in anywise belonging unto the said Benjamin Hunter, Jr., his heirs and assigns forever. And we do hereby bind ourselves, our heirs, executors, administrators, successors and assigns to warrant and forever defend all and singular the said lands and premises unto the said Benjamin Hunter, Jr., his heirs and assigns, against every person whomsoever lawfully claiming or to claim the same or any part thereof, by through or under us, or either or any of us. In witness whereof the said Tyrrell-Garth Investment Company and the members thereof have executed these presents on this the 27th day of July, A.D. 1931.

H. C. Tyrrell Thomas Garth J. W. Garth, Individually and as the Members of Tyrrell-Garth Investment Company.

The State of Oklahoma, County of ______ Before me the undersigned authority a notary public in and for Tulsa County, Oklahoma on this day personally appeared H. C. Tyrrell, known to me to be the person whose name is subscribed to the foregoing instrument of writing and acknowledged to me that he executed the same for the purposes and consideration therein expressed and in his individual capacity and as a member of Tyrrell-Garth Investment Company.

Given under my hand and seal of office this the 27th day of July, A.D. 1931.

Frank H. Shreck, Notary Public in and for Tulsa County, Oklahoma.

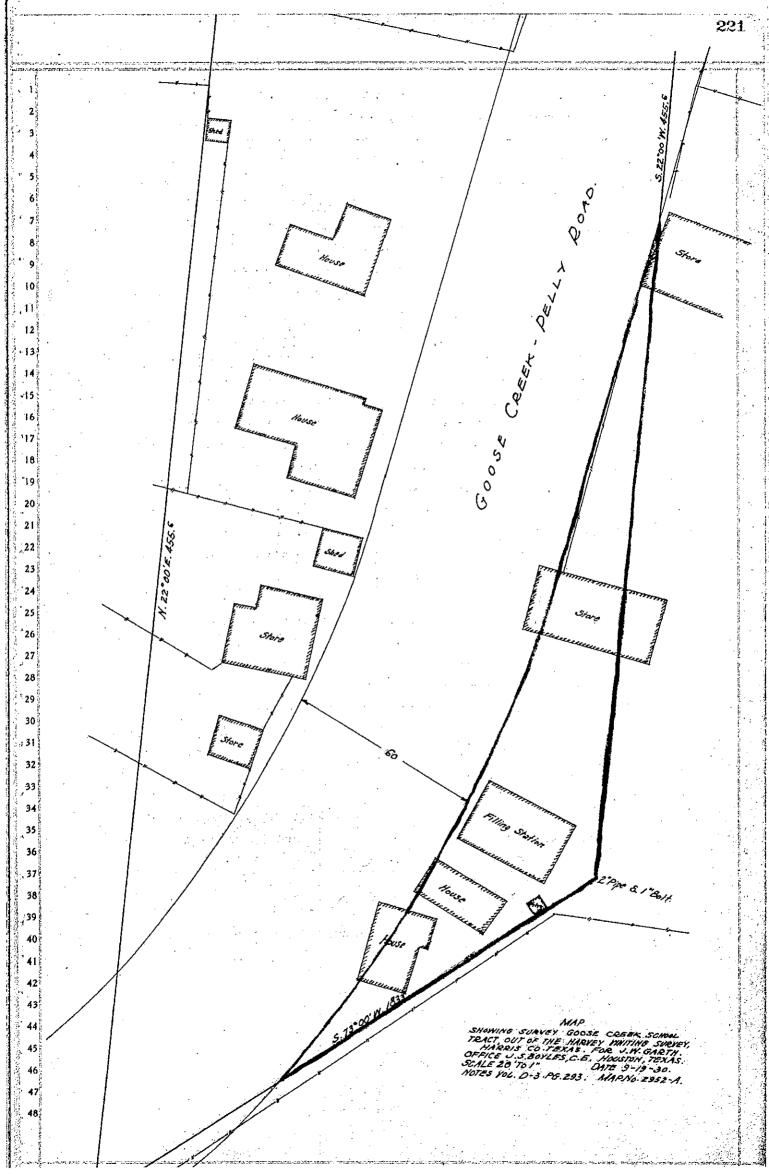
My Com. expires July 3, 1932 (Seal)

The State of Texas, County of Harris Before me the undersigned authority a notary public in and for Harris County, Texas on this day personally appeared Thomas Garth and J. W. Garth, Jr., known to me to be the persons whose names are subscribed to the foregoing instrument of writing, and severally acknowledged to me that they executed the same for the purposes and consideration therein expressed and in their individual capacities and as members of Tyrrell-Garth Investment Company. Given under my hand and seal of office this the 28th day of July, A.D. 1931.

L.O.Atkins, Notary Public in and for Harris County, Texas (Seal

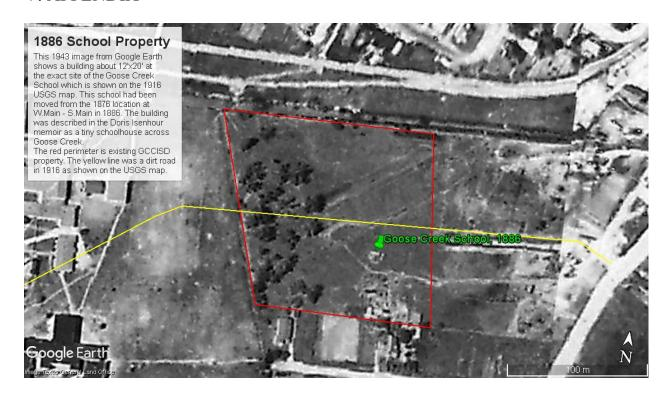
For Map See Following Page

-:-



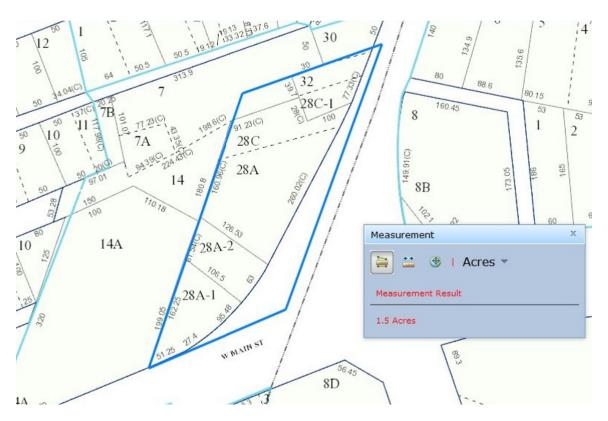
Filed for record Aug. 12, 1931 at 9:45 o'clock A.M. Recorded Aug. 14, 1931 at 12:50 o'clock P.M.

(Cleent Oburnsen) Clerk County Court, Harris County, Texas, By B. histen Deputy



"Goose Creek School House." 29°43.731'N and 94°58.274'W. Google Earth. December 31, 1943



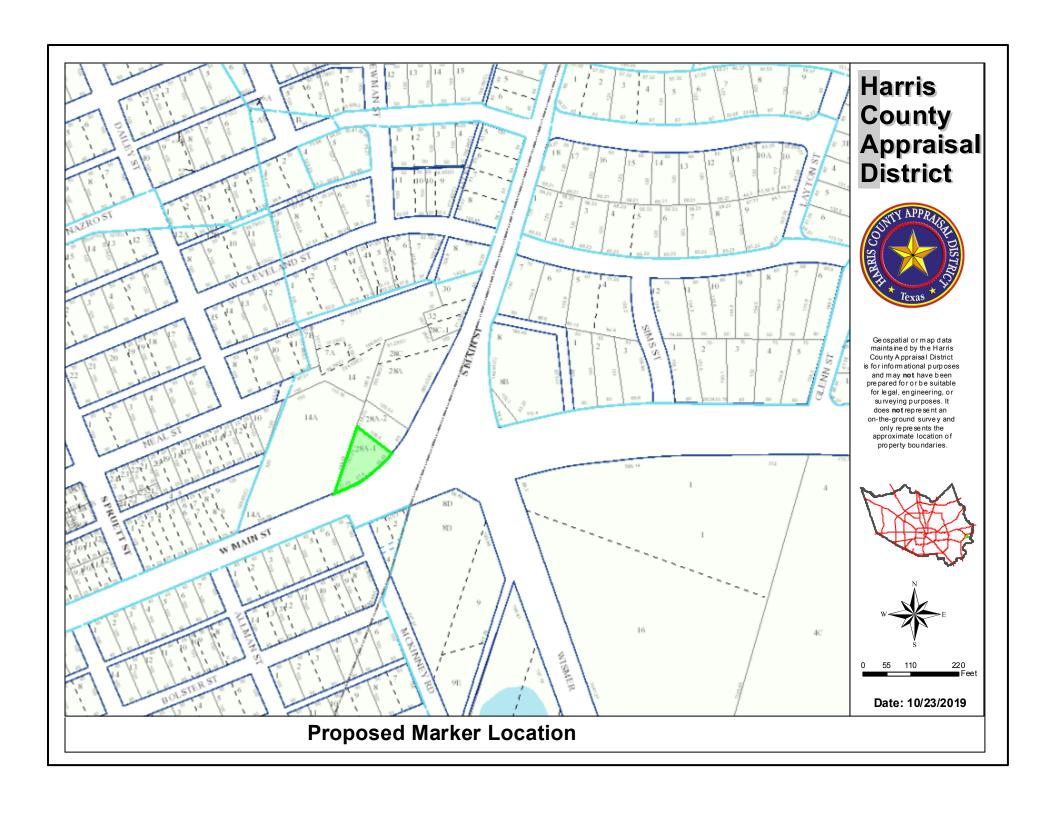




Looking north up South Main Street
The buildings are on the former school land.



Looking west down West Main Street, The buildings are on the former school land The two trees are on the edge of the land



Print Details

HARRIS COUNTY APPRAISAL DISTRICT REAL PROPERTY ACCOUNT INFORMATION 0451440050302

Tax Year: 2020

Print

Owner and Property Information											
Owner Name & MEREDITH RANDY D Mailing Address: 1319 S MAIN ST BAYTOWN TX 77520-7165					gal Descriptio	ABS ss: 131	28A-1 5T 840 H WH 9 S MAIN ST 7TOWN TX 7	•			
State Class Code	Land Use Code	Building Class	Total Units	Land Area	Build Are	_	Net Rentable Area	Neighborhood	Market Area	Map Facet	Key Map ^{ïċ½}
F1 Real, Commercial	8001 Land Neighborhood Section 1	E	0	9,932 SF	1,4	64	0	9454.02	5014 East	6356B	541B

Value Status Information

Value Status	Shared CAD		
All Values Pending	No		

Exemptions and Jurisdictions

Exemption Type	Districts	Jurisdictions	Exemption Value	ARB Status	2019 Rate	2020 Rate
None	016	GOOSE CREEK CISD	Pending	Pending	1.354280	
	040	HARRIS COUNTY	Pending	Pending	0.407130	
	041	HARRIS CO FLOOD CNTRL	Pending	Pending	0.027920	
	042	PORT OF HOUSTON AUTHY	Pending	Pending	0.010740	
	043	HARRIS CO HOSP DIST	Pending	Pending	0.165910	
	044 HARRIS CO EDUC DEPT		Pending	Pending	0.005000	
	046	LEE JR COLLEGE DIST	Pending	Pending	0.230100	
	051	CITY OF BAYTOWN	Pending	Pending	0.802030	

Texas law prohibits us from displaying residential photographs, sketches, floor plans, or information indicating the age of a property owner on our website. You can inspect this information or get a copy at **HCAD's information center at 13013 NW** Freeway.

Valuations

Va	lue as of January 1, 201	9	Value	as of January 1, 202	0
	Market	Appraised		Market	Appraised
Land	18,597		Land		
Improvement	11,403		Improvement		
Total	30,000	30,000	Total	Pending	Pending

Land

	Market Value Land											
Line	Description	Site Code	Unit Type	llinite	Size Factor	Site Factor	Appr O/R Factor	Appr O/R Reason	Total Adj	Unit Price	Adj Unit Price	Value
1	8001 Land Neighborhood Section 1	4332	SF	7,432	1.00	1.00	1.00		1.00	Pending	Pending	Pending
2	8001 Land Neighborhood Section 1	4332	SF	2,500	1.00	1.00	0.25	Restr or Non- Conf	0.25	Pending	Pending	Pending

Building

Building	Year Built	Туре	Style	Quality	Impr Sq Ft	Building Details
1	1920	Auto Service Garage	Service Repair Garage	Low	1,464	Displayed

Building Details (1)

Building Data					
Element	Detail				
Cooling Type	None				

Building Areas							
	Description	Area					
	CNPY ROOF W/ SLAB -C	384					

2/5/2020, 8:38 PM 1 of 2

Functional Utility	Poor			
Heating Type	None			
Partition Type	Below Normal			
Physical Condition	Poor			
Plumbing Type	Minimum			
Sprinkler Type	None			
Exterior Wall	Brick / Stone			
Economic Obsolescence	Fair			
Market Index Adjustment	100% No Mkt Adjustment			
Element	Units			
Wall Height	11			
OH Door: Wood / Mtl	1			
Interior Finish Percent	100			

DACE ADEA DDI	1 464
DASE AREA PRI	1,404

Extra Features

Line	Description	Quality	Condition	Units	Year Bulit
1	CANOPY ROOF AND SLAB	Average	Poor	600.00	1980

2 of 2